






Guided experiences

BY BIKE THROUGH THE ŠALEK VALLEY

Between hills, forests, rivers and lakes, go uphill, uphill towards the sun with a cycling guide and using your own drive. Go find new stories, views and experiences.

Find the right route for yourself.



ROUTE 3 - Around the surroundings of Topolšica

From the spa town of Topolšica we will go along its hillsides. The path will first lead us to Lom with beautiful views of the Šalek valley. It is home to over 140 species of butterflies throughout the year. We will continue to the Žlebnik farm and to the southernmost preserved chimney in Europe - Kavčnik's chimney. A descent past the ruins of Fortenek Castle to the Apat Tourist Farm awaits us. Finally, the path past the villages of Raven and Lajš, back to Terme Topolšica awaits us.

A varied and full of views circular touring and cycling route.

LENGTH: 31.35 km

ALTITUDE DIFFERENCE: 1,067 m **HIGHEST POINT:** 884 m

INDICATIVE TIME: 3-4 hours

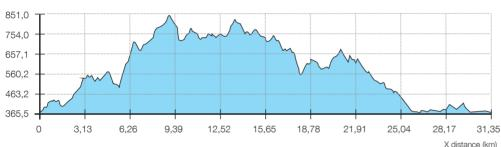
DIFFICULTY: medium demanding tour

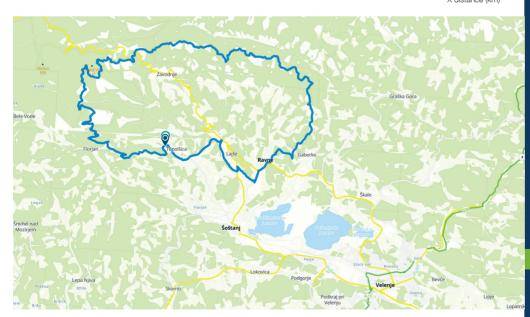
(ascent V2, descent S3)

SUBSTRATE: macadam, asphalt, forest train

PANORAMA: ***







Take the opportunity for activities in the nature of the Šalek valley and don't forget that you can experience hidden routes also with a cycling guide!

Individuals or a group of friends can hire a professional cycling guide with many years of experience.

Advantages of cycling with a guide:

- knowledge of the terrain and sights along the bike path,
- flexibility according to your knowledge and fitness,
- help with bike settings,
- tips for improving your riding technique, which will allow you to enjoy and make the most of your bike.

Our cycling guides are licensed by the TKV1 Touring Cycling Guide.

Information and reservations:

Šalek Valley Tourist Board Stari trg 3, SI-3320 Velenje, Slovenia

** +386 3 896 17 15

www.visitsaleska.si



www.visitsaleska.si

ROUTE 1 - To the mountain of attacks

ROUTE 2 - Along the cultural heritage of Šoštanj

ROUTE 3 - Around the surroundings of Topolšica

ROUTE 4 - To Škalski hrib hill

ROUTE 5 - Following Martin's paths