ROUTE 5 - Following Martin's paths








Guided experiences BY BIKE THROUGH THE ŠALEK VALLEY

Between hills, forests, rivers and lakes, go uphill, uphill towards the sun with a cycling guide and using your own drive. Go find new stories, views and experiences.

Find the right route for yourself.

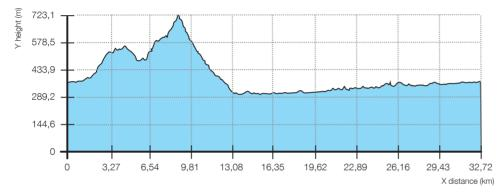


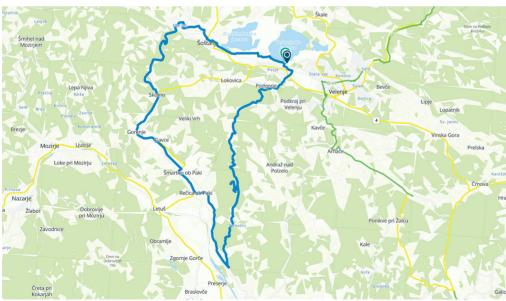
ROUTE 5 - Following Martin's paths

From Velenje beach we will head south of the Šalek valley - past Podkraj towards the top of the former pilgrimage centre on Mount Oljka. From here we descend towards Polzela to the wine-growing place Šmartno ob Paki. At the end, after the bends along the river Paka in Penko, back to Velenje beach.

Varied circular touring and cycling route.

LENGTH: 32.72 km ALTITUDE DIFFERENCE: 649 m HIGHEST POINT: 718 m INDICATIVE TIME: 3-4 hours DIFFICULTY: medium demanding tour (ascent V2, descent S2) SUBSTRATE: macadam, asphalt PANORAMA: ****





Take the opportunity for activities in the nature of the Šalek valley and don't forget that you can experience hidden routes also with a cycling guide!

Individuals or a group of friends can hire a professional cycling guide with many years of experience.

Advantages of cycling with a guide:

- knowledge of the terrain and sights along the bike path,
- flexibility according to your knowledge and fitness,
- help with bike settings,
- tips for improving your riding technique, which will allow you to enjoy and make the most of your bike.

Our cycling guides are licensed by the TKV1 Touring Cycling Guide.

Information and reservations:

Šalek Valley Tourist Board

Stari trg 3, SI-3320 Velenje, Slovenia ⊠ turizem@velenje.si ☎ +386 3 896 17 15

🚱 www.visitsaleska.si



www.visitsaleska.si

ROUTE 1 - To the mountain of attacks ROUTE 2 - Along the cultural heritage of Šoštanj ROUTE 3 - Around the surroundings of Topolšica ROUTE 4 - To Škalski hrib hill

ROUTE 5 - Following Martin's paths